

# Heritage Oshawa Inventory of City of Oshawa Heritage Properties

Updated June 2025

# What are Class A & Class B Properties?

The Heritage Oshawa Inventory identifies properties of potential cultural heritage value or interest within the City of Oshawa. The Inventory includes all properties that Heritage Oshawa has identified as Class "A" or Class "B". Class "A" Properties have been evaluated by Heritage Oshawa and are determined to have the highest potential for designation. Class "B" Properties have been evaluated by Heritage Oshawa and are determined to have good potential for designation.

The Inventory currently has over 500 properties throughout Oshawa listed. All Class A and B properties within the Inventory have been deemed significant by Heritage Oshawa in terms of their historical significance within the City of Oshawa.

The following is a listing of all Class A and B Properties, sorted alphabetically by street name. Entries are further sorted by street direction (i.e. "King Street East" properties are before "King Street West" properties).





Address: 18 Aberdeen St Status: Class B

Built in c. 1919



Address: 46 Aberdeen St

Status: Class A

Built in 1915

# Notes

House was moved from 291 Simcoe St N circa 1929-1930. Originally addressed Masson St



Address: 47 Aberdeen St

Status: Class A

Built in 1943

Address: 37 Adelaide Ave W

Status: Class A

Built in 1860



Address: 149 Agnes St

Status: Class B

Built in 1925



Address: 153 Agnes St

Status: Class B



Address: 0 Albert St

Status: Class A

Property Name: Albert St Bridge

# Notes

Reconstruction completed in 2006



Address: 65 Albert St

Status: Class B

Built in 1900



Address: 86 Albert St

Status: Class B

Built in 1900



Address: 189 Albert St

Status: Class B

Built in 1885



Address: 222 Albert St

Status: Class B

Built in 1900



Address: 223 Albert St

Status: Class B





Address: 323 Albert St

Status: Class B

Built in 1900



Address: 334 Albert St

Status: Class A

Status: Class A

Address: 348 Albert St 33 Olive Ave

Property Name: New Life Centre

Built in 1928 by C.C. Stenhouse

# Notes

Former Albert St United Church. Property includes both 348 Albert Street and 33 Olive avenue. Class A status applies to both buildings.



Address: 482 Albert St

Status: Class B

Built in 1890



Address: 484 Albert St

Status: Class B



Address: 597 Albert St

Address: 781 Albert St

Address: 126 Alma St

Status: Class A

Status: Class B

Status: Class B

Property Name: St George the Great Martyr Ukrainian Catholic Church

Built in 1955

Built in 1880

Built in 1900

RII III

Address: 313 Anderson Ave

Status: Class B

Built in 1900

#### Notes

Was originally at corner of Park Road and King St (northwest corner) then moved to Anderson House was moved 3 times



Address: 130 Annis St

Status: Class B



Property Name: Kinsmen Stadium

#### Notes

Outdoor sports stadium

Built in 1900



Address: 352 Arthur St

Address: 174 Arthur St

Status: Class B

Status: Class B

Built in c. 1880



Address: 151 Athol St E 61 Charles St Status: Class A

61 Charles St

Property Name: Alger Press Building

Built in 1903 Research Report conducted by Melissa Cole

in 2006

# Notes

Property contains both 151 Athol Street and 61 Charles Street. Class A status applies solely to 61 Charles Street.



Address: 185 Athol St E

Status: Class B



Address: 518 Athol St E

Status: Class B

Address: 33 Avenue St

Status: Class B

Built in 1900



Address: 83 Avenue St

Status: Class A

Built in 1880



Address: 9 Bagot St

Status: Class B

Built in 1875



Address: 65 Bagot St

Status: Class A

Property Name: McLaughlin Library





Address: 35 Bloor St E 31 Bloor St E Status: Class A

Property Name: St John the Baptist Ukrainian Orthodox Church

Built in 1949

### Notes

Property contains both 31 and 35 Bloor street East. Class A status applies to both addresses.



Address: 27 Bond St E

22-28 King St E, 10 Ontario St, 15-31 Bond St E Status: Class B

Built in 1880

# Notes

Property includes 22, 24, 26, and 28 King Street East, 10 Ontario Street, and 15 - 31 Bond Street East. Class B status applies only to the four King Street East addresses



Address: 14 Bond St W Status: Class A 10, 12, 16 Bond St W

Property Name: Traicus Buildings

Built in 1880 Research Report conducted by Melissa Cole

in 2007

#### Notes

Property includes 10, 12, 14 and 16 Bond Street West. Class A status applies solely to 10, 12 and 14 Bond Street West.





Property Name: Windfields Farm

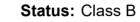
Built in 1890

in 2002

# Notes

November 2002 Unterman McPhail Heritage Impact Study Report

Address: 26 Brock St E





Built in 1870



Built in 1925





Address: 38 Brock St E

Status: Class B



Address: 64 Brock St E

Status: Class A

Built in 1900

Built in 1910



Address: 78 Brock St E

Status: Class B

Built in 1900



Address: 104 Brock St E

Address: 126 Brock St E

Status: Class B

Built in 1920



1

Built in 1920



Address: 143 Brock St E

Status: Class B

Status: Class B



Amending Designation By-law 35-2015

Address: 19 Brock St W

Status: Class B



Built in 1860



Address: 25 Brock St W

Status: Class B

Built in 1914



Address: 34 Brock St W 32 Brock St W Status: Class B

Built in 1890

# Notes

Property includes both 32 and 34 Brock Street West. Class B status applies to both addresses.



Address: 42 Brock St W

Status: Class B

Built in 1850



Address: 75 Brock St W

Status: Class B



Address: 90 Brock St W 92 Brock St W

Address: 103 Brock St W

Status: Class B

Status: Class B

Built in 1880

Built in 1850



Address: 118 Brock St W

Status: Class B

Built in 1860

Address: 16 Bruce St

Status: Class A

71 Simcoe St S

Property Name: Oshawa Community Church (Formerly St. Andrew's United Church)

Built in 1899 Research Report conducted by Su Murdoch Historical Consulting in 2005

#### Notes

Property includes both 71 Simcoe Street South and 16 Bruce Street. Class A status applies to both addresses.



Status: Class B

Built in 1900

# Notes

Building connected to Oshawa Community Church (65 Simcoe St S)



Status: Class B

Built in c. 1890

#### Notes

Property includes 87, 91 Celina Street and 31 Bruce Street. Class B status applies to all three buildings.



Built in 1885





Built in 1943

Address: 65 Buckingham Ave Status: Class B



Property Name: Alexandra Park

Built in c. 1907Research Report conducted by Su Murdoch Historical Consultingin 2003

#### Notes

Former home of the Oshawa Fair, horse racing and multiple sports facilities.

Address: 688 Carnegie Ave

Address: 160 Cadillac Ave N

Property Name: Mabel Robson House

Built in 1957 Research Report conducted by Su Murdoch Historical Consulting in 2005



Address: 725 Cedar St

Status: Class B

Status: Class B

Status: Class A

Built in 1910

# Notes

Former Community Well Building

Address: 11 Celina St

Status: Class B



Built in 1920



Address: 97 Celina St

Status: Class B

Built in 1880



Address: 136 Celina St

Status: Class B



Address: 172 Celina St

Status: Class B

Built in 1900

Notes



Address: 193 Celina St

Status: Class B

Built in 1885



Address: 204 Celina St 208 Celina St, 201-207 Simcoe St S Status: Class B

Built in 1900

#### Notes

Property includes 204, 208 Celina Street and 201-207 Simcoe Street South, however Class B status applies to building at 208 Celina Street only.



Address: 247 Celina St

Status: Class B

Built in 1900

Notes



#### Notes



Built in 1875



Built in 1900



Address: 381 Celina St

Status: Class B

Built in 1900



Address: 140 Central Park Blvd N Status: Class B



Address: 217 Centre St N

Status: Class B





Address: 51 Centre St S

Status: Class A

Property Name: St. George's Memorial Anglican Church

Built in c. 1858 by Eden Smith & Sons Company, Toronto

 Address: 79 Centre St S
 Status: Class A

 Built in c. 1925
 Status: Class A

#### Notes

Address: 83 Centre St S

Status: Class A

Built in c. 1923

#### Notes



Address: 91 Centre St S

Status: Class A

Property Name: Masonic Temple

Built in 1928Research Report conducted by Su Murdoch Historical Consultingin 2002



Address: 168 Centre St S

Address: 169 Centre St S

Address: 175 Centre St S

Status: Class A

Status: Class A

Status: Class B

Status: Class B

Property Name: E.A. Lovell School

Built in 1924Research Report conducted by Su Murdoch Historical Consultingin 1999

Built in 1890



Built in 1905



Built in 1890



Address: 179 Centre St S

Status: Class B

Built in 1875



Address: 190 Centre St S

Status: Class B

Address: 214 Centre St S

Status: Class B

Plaque Historic Building



Built in 1905

216 Centre St S Built in 1920 Address: 254 Centre St S Status: Class A Property Name: Rotary Hall Address: 300 Centre St S Status: Class A Property Name: Pinewood Centre Built in 1929 Research Report conducted by Unknown in 2000 Plaque Historic Building Address: 328 Centre St S Status: Class B Built in 1900 Address: 330 Centre St S Status: Class B



Address: 445 Centre St S Status: Class B

Built in 1850



Address: 75 Charles St

Status: Class B

Built in 1890

Address: 10 Colborne St E

Status: Class B



Address: 20 Colborne St E

Status: Class B

Built in 1850

Address: 50 Colborne St E Status: Class B

Built in 1923



Address: 64 Colborne St E

Status: Class A

Built in 1935

Notes St. John's Ambulance





Address: 56 Colborne St W 52 Colborne St W Status: Class B

Built in 1860

# Notes

Property contains both 52 and 56 Colborne Street West. Class B status applies to both addresses.



Built in 1870

Address: 79 Colborne St W

Address: 75 Colborne St W

Status: Class B

Status: Class B



Built in c. 1920



Built in 1905



Address: 213 College Ave


Status: Class B

Status: Class A

Notes

Property includes both Gifford Hill and Port of Oshawa, however Class A status only applies to Gifford Hill. Original site of the Pioneer Cemetery and the Benjamin Wilson homestead.





Built in 1860

Address: 34 Columbus Rd E

Status: Class B

Status: Class A

Status: Class B

Built in 1900

Address: 44 Columbus Rd E

Status: Class B

Built in 1900



Address: 57 Columbus Rd E

Status: Class B

Built in 1928



Address: 252 Columbus Rd E

Status: Class B



Address: 286 Columbus Rd E



Address: 310 Columbus Rd E

Status: Class A

Status: Class A

Built in 1890

Address: 6 Columbus Rd W

Status: Class B

Built in 1900

Address: 12 Columbus Rd W Status: Class B



Address: 19 Columbus Rd W

Status: Class A



Address: 20 Columbus Rd W

Status: Class B







Built in 1885

Address: 138 Columbus Rd W

Status: Class B

Status: Class B



Built in c. 1930

#### Notes



Address: 201 Columbus Rd W

Address: 209 Columbus Rd W

Status: Class A


Status: Class A



Address: 342 Columbus Rd W Status: Class B



Address: 625 Columbus Rd W Status: Class B



Built in 1860

Address: 655 Columbus Rd W

Status: Class B

Status: Class B

Address: 156 Conant St

Status: Class B



Built in 1900



Built in 1840Research Report conducted by Su Murdoch Historical Consultingin 2005

Notes



Research Report conducted by Su Murdoch Historical Consulting in 2002



Address: 62 Connaught St Status: Class A

Built in 1923

Address: 132 Connaught St

Status: Class B

Status: Class B



Built in 1905

Address: 300 Court St

Address: 256 Court St

Status: Class B



Property Name: Church of the Good Shepherd

Built in 1925



Address: 555 Cubert St 557 Cubert St Status: Class B

Built in 1900

#### Notes

Property includes both 555 Cubert Street and 557 Cubert Street. Class B status applies to both addresses.



Address: 70 Drew St

Status: Class B





Address: 32 Elgin St E

Address: 40 Elgin St E

Status: Class A

Status: Class B

Property Name: Harper-Saunders House

Built in 1910Research Report conducted by Su Murdoch Historical Consultingin 2002



Built in 1920

Address: 44 Elgin St E

Status: Class A

Built in 1925



Address: 58 Elgin St E

Status: Class B

Built in 1920



Address: 64 Elgin St E

Status: Class B





Address: 76 Elgin St E

Status: Class B

Property Name: Dickson House

Built in 1910 Research Report conducted by Melissa Cole

in 2013



Address: 102 Elgin St W

Address: 310 Elgin St E

Status: Class B

Status: Class B

Built in 1885



Built in 1900



Address: 25 Fairbanks Ave

Address: 206 Eulalie Ave

Status: Class B

Status: Class B



Address: 40 Fairbanks Ave

Address: 194 Farewell St

Status: Class B

Status: Class B

Built in 1914

Built in 1910

Built in 1860



Address: 1215 Grandview St N

N Status: Class B

Built in 1900



Research Report conducted by Melissa Cole

in 2006



Property Name: Hancock House

Built in 1870 Research Report conducted by Melissa Cole

in 2008

Status: Class B

# Notes

Formerly 1396 Winchester Road East, address changed as a result of 407 construction rerouting Grandview St N and Winchester Rd E



Built in 1890





Built in 1880



Address: 3875 Grandview St N Status: Class A





Address: 123 Grandview St S

St S Status: Class B



Address: 217 Grandview St S

Status: Class A

Status: Class A

Status: Class B

Address: 565 Grierson St

Built in c.1930




Built in 1860

**Notes** Currently 960 sq. ft., has had a few additions



#### Notes

Built in 1931 by Howard Stacey, a stone mason. Originally formed from stones cleared from the farmer's field across the street that cost ten dollars. In addition, stones traded with other stone masons from around the world, including Mexico, Peru, Italy and Greece make up the stone work. There is a beautiful aquarium in the back sunroom that had a water pump in it and many goldfish would swim around the room. Friend to Sam McLaughlin who gave him one of the first Japanese orchids in Canada when McLaughlin brought three of them home from Japan.



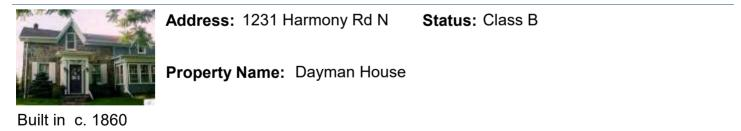
Built in 1835

#### Notes

Oldest house in Oshawa next to Guy House which was also built in mid-1830's



Address: 925 Harmony Rd N Status: Class B



Research Report conducted by Su Murdoch Historical Consulting in 2003

Plaque Historic Building



Address: 3189 Harmony Rd N

Status: Class A



Built in 1860



Address: 0 Harmony Rd S South of 23 Harmony Rd S

Address: 4150 Harmony Rd N

Harmony Ru S

Property Name: Farewell-Harmony Cemetery



Address: 156 Harmony Rd S

Status: Class B

Status: Class A

Status: Class B

Status: Class A

Built in 1870



Address: 59 Harold St

Status: Class B

Built in 1903



Address: 65 Harold St

Status: Class B



Address: 12 Hemlock St 14 Hemlock St Status: Class B

Built in 1900

Address: 225 Hibbert Ave

Status: Class B



Address: 1 Hospital Court

Status: Class A

in 2006

Property Name: McLaughlin Hall

Built in 1946 Research Report conducted by Melissa Cole

Notes

Formerly 362 Simcoe St N, formerly nurses' residence, now hospital offices



Address: 14 Hospital Court Status: Class B



Research Report conducted by Su Murdoch Historical Consulting in 2005

Notes Former Knob Hill Farms



Address: 500 Howden Rd E

Status: Class A

Built in 1900

# Notes

Addition constructed in 2016



Address: 840 Howden Rd E Sta

Status: Class A

in 2010

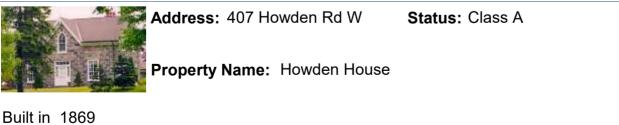
Property Name: Martinscroft

Built in 1870 Research Report conducted by Melissa Cole

Address: 1282 Howden Rd E Status: Class B



Built in 1900



Research Report conducted by Su Murdoch Historical Consulting in 2003



Built in 1875



Address: 410 Jarvis St

Status: Class B

Status: Class B

Address: 214 Kendal Ave

Address: 227 Kendal Ave

Status: Class B

Status: Class B

Built in 1887

Built in 1910

Address: 232 Kendal Ave Status: Class B

Built in 1910



Address: 233 Kendal Ave

Status: Class B



Built in 1905

Address: 61 Kenneth Ave

Status: Class B

Status: Class B

Built in 1905



Address: 6 King St E 8, 10, 12, 14, 16, 18 King St E Property Name: Lovell Drugs

Built in 1860 Research Report conducted by Melissa Cole

in 2017

# Notes

Property includes 6, 8, 10, 12, 14, 16, and 18 King Street East. Class B status applies to all seven addresses.



Built in 1872



Address: 27 King St E 29, 33 King St E, 5 Celina St

Status: Class B

Property Name: Disney Block

Built in 1920

# Notes

Property includes 27, 29 and 33 King Street East and 5 Celina Street. Class B status applies to all four addresses.



Address: 35 King St E 37 King St E, 7, 9, 11 Celina St

Property Name: Alger Building

Built in 1928 Research Report conducted by Su Murdoch Historical Consulting in 2005

Plaque Historic Building

# Notes

Property includes 35 and 37 King Street East, 7, 9 and 11 Celina Street. Class A status applies to all five addresses.



Address: 67 King St E 69, 73, 75, 77 King St E

Status: Class B

Status: Class A

Built in 1848 by

Sproule

## Notes

Property includes 67, 69, 73, 75 and 77 King Street East. Class B status applies only to 67 and 69 King Street East.



Built in 1903 Research Report conducted by Patricia K. Neal

in 1997

# Notes

Home of former mayor of Oshawa, J. W. Fowke. Library (structure on right) modeled after parliamentary library in Ottawa



Address: 144 King St E Status: Class B

Built in 1952

Notes



Status: Class B

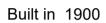
Built in c. 1900

#### Notes

Property includes 169 and 171 King Street East. Class B status applies to both buildings

Address: 198 King St E

Status: Class B



Address: 225 King St E

Built in 1900

Address: 231 King St E

Status: Class B

Status: Class A

Built in 1905



Address: 235 King St E

Status: Class B



Address: 282 King St E

Status: Class B



Built in 1925



Address: 291 King St E

Status: Class A

Status: Class B

Built in 1924



Built in 1925



Address: 296 King St E

Address: 292 King St E

Status: Class B

Built in 1925

Notes

Has a plaque "Weim Himmel"



Address: 299 King St E Status: Class A

Built in 1912



Address: 300 King St E

Status: Class B



Address: 307 King St E Status: Class A

Address: 308 King St E

Status: Class B

Built in c. 1911



Built in 1925

Address: 312 King St E

Status: Class B



Address: 313 King St E

Status: Class A

Built in 1910





Address: 317 King St E

Status: Class A



Address: 320 King St E Status: Class A

Built in 1925



Address: 321 King St E

Status: Class B

Status: Class B

Status: Class B

Address: 329 King St E

Property Name: WB. Rowe House

Address: 334 King St E

Built in 1909

in 1999



Built in 1928

Amending Designation By-law 31-2010





Address: 338 King St E

Status: Class B



Address: 339 King St E Status: Class B

Address: 342 King St E

Status: Class A

Built in 1925



Address: 343 King St E

Address: 347 King St E

Status: Class A

Status: Class B



Built in 1926



Built in 1925



Address: 351 King St E

Status: Class B

Status: Class A



Address: 354 King St E Status: Class B

Built in c. 1910



Address: 359 King St E

Address: 360 King St E

Status: Class B

Status: Class A



Built in 1923



Address: 365 King St E

Status: Class A

Built in 1928



Address: 366 King St E

Status: Class A

Built in 1925



Address: 371 King St E

Status: Class A



Address: 372 King St E Status: Class A

Address: 376 King St E

Status: Class A

Built in 1927

Built in 1927

Address: 377 King St E

Status: Class B



Address: 385 King St E

Status: Class A

Status: Class B

Built in 1930



Research Report conducted by Patricia K. Neal

in 1997





Address: 400 King St E Status: Class A

Built in 1925



Address: 403 King St E

Status: Class B

Address: 407 King St E

Address: 411 King St E

Status: Class B

Status: Class A

Status: Class A



Built in 1920



Address: 428 King St E

Status: Class B



Address: 432 King st E

Status: Class B



Address: 435 King St E Status: Class A

Built in 1925





Address: 441 King St E

Status: Class A

Built in 1927



Address: 436 King St E Status: Class B

Address: 440 King St E Status: Class B



Address: 459 King St E

Status: Class B



Address: 463 King St E Status: Class B





Built in 1939 Research Report conducted by Melissa Cole

in 2007



Address: 470 King St E

Status: Class A

Address: 480 King St E

Status: Class A



Address: 500 King St E

Status: Class B

### Notes

Sept 28/17 Heritage Oshawa meeting



Address: 504 King St E

Status: Class B

Built in 1946

### Notes

Possibly the gardener's cottage for 494 King St E



Address: 508 King St E


Status: Class A



Built in c. 1930

#### Notes

Was once an accessory residence to 46 Riverside Dr N





Built in 1900



Address: 929 King St E

Address: 939 King St E

Address: 1049 King St E

Status: Class B

Status: Class A

Status: Class B

Built in 1916



Built in 1920





Address: 1119 King St E



Status: Class B



Address: 13 King St W

Status: Class A



Property Name: William J. Cowan Block

Built in 1861 Research Report conducted by Patricia K. Neal

in 1997



Address: 15 King St W

Status: Class A

Property Name: William J. Cowan Block

Built in 1860	
Research Report conducted by Patricia K. Neal	

Address: 17 King St W

Status: Class A

Property Name: William J. Cowan Block

Built in 1860 Research Report conducted by Patricia K. Neal

in 1997

in 1997



Address: 19 King St W

Status: Class A

Property Name: William J. Cowan Block

Built in 1860 Research Report conducted by Patricia K. Neal

in 1997



Address: 21 King St W 23 King St W Status: Class A

Property Name: Hawkins Hardware

Built in 1860 Research Report conducted by Patricia K. Neal

in 1997



Address: 82 King St W Status: Class A 78 King St W Property Name: M. Collis Building

Built in 1928 by C. C. StenhouseResearch Report conducted by Melissa Colein 2019

# Notes

Property includes both 78 and 82 King Street West. Class A status applies to both addresses.



Built in 1908



Address: 773 King St W

Status: Class B

Status: Class B

Built in 1875 Research Report conducted by Melissa Cole

in 2010



Address: 13 Knights Rd

Status: Class B

Built in 1900

Notes

Former ticket building for train station on current CN corridor





Address: 20 Lasalle Ct 22 Lasalle Ct Status: Class B

## Notes

Property includes both 20 and 22 Lasalle Court. Class A status applies to both addresses.



Address: 24 Lasalle Ct 26, 28 Lasalle Ct Status: Class B

## Notes

Property includes 24, 26 and 28 Lasalle Court. Class A status applies to all three addresses.



Address: 30 Lasalle Ct 32 Lasalle Ct Status: Class B

#### Notes

Property includes both 30 and 32 Lasalle Court. Class A status applies to both addresses.



Address: 34 Lasalle Ct

Status: Class A



Status: Class B

Status: Class B

Built in 1860

### Notes

Property includes both 15 and 17 Lloyd Street. Class B status applies to both addresses.



Built in 1900

 Address: 39 Lloyd St
 Status: Class A

 Built in 1908
 Status



Address: 21 Maple St

Address: 463 Madison Ave

Status: Class B

Status: Class B





Address: 185 Mary St N

Status: Class B

Status: Class B

Built in 1910

#### Notes

Property incldues both 765 and 767 Margaret Avenue. Class B status applies to both addresses.



Built in 1900



Built in 1925



Address: 224 Mary St N

Status: Class B

Built in 1900



Built in 1900



Address: 342 Mary St N

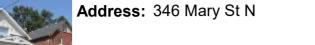
Address: 232 Mary St N

Status: Class B

Status: Class B



Address: 344 Mary St N Status: Class B



Status: Class B



Address: 348 Mary St N

Status: Class B

Status: Class A

Address: 360 Mary St N

Built in 1939





Address: 398 Mary St N

Status: Class B

Built in 1924



Address: 403 Mary St N Status: Class B



Address: 425 Mary St N Status: Class A

Status: Class B

Status: Class B

Address: 699 Mary St N

Address: 751 Mary St N



Address: 763 Mary St N

Status: Class B



Address: 775 Mary St N

Status: Class B



Address: 780 Mary St N

Status: Class B



Address: 359 Masson St

Status: Class B



Status: Class B

Status: Class B

Address: 695 Masson St



Address: 701 Masson St

Address: 739 Masson St

Status: Class B

Address: 757 Masson St

Status: Class B

Address: 765 Masson St Status: Class A



Address: 787 Masson St

Status: Class B





Address: 20 McGrigor St

Status: Class B

Built in 1885



Address: 33 McGrigor St

Status: Class A

Property Name: Adelaide House YWCA

Built in c. 1920Research Report conducted by Su Murdoch Historical Consultingin 2002



Address: 36 McGrigor St

Status: Class B

Built in 1905



Address: 66 McGrigor St

Status: Class B

Built in 1915



Address: 70 McGrigor St

Status: Class B



Address: 71 McGrigor St

Status: Class B

Built in 1900



Address: 77 McGrigor St

Status: Class B

Built in 1900



Address: 65 McMillan Dr 67 McMillan Dr Status: Class B

Built in 1870

# Notes

Property includes both 65 and 67 McMillan Drive. Class B status applies to both addresses.



Address: 81 McMillan Dr

Status: Class B

Built in 1885



Address: 91 McMillan Dr

Status: Class B

Built in 1895



Address: 93 McMillan Dr

Status: Class B



Address: 24 Mill St

Status: Class B

Built in 1900



Address: 49 Mill St 51 Mill St Status: Class B

Built in 1890



Address: 176 Mill St

Status: Class B

Built in 1900



Address: 189 Mill St

Status: Class B

Built in 1900



Address: 181 Monck St

Status: Class B

Built in 1890



Address: 30 Nassau St

Status: Class B



Built in 1890



Address: 70 Nassau St

Status: Class B

Built in 1900



Address: 76 Nassau St

Status: Class B

Property Name: Dingle House

Built in 1886 Research Report conducted by Patricia K. Neal

in 1997



Address: 216 Nassau St

Status: Class B

Built in 1900



Address: 4681 Old Simcoe St

Status: Class B



Address: 106 Olive Ave

Status: Class A

106-120, 122.5-136, 142-148, 158-168 Olive Ave

Property Name: Olive Ave Row Houses, north side of Olive Avenue

Built in c. 1910 Research Report conducted by Melissa Cole

in 2006

#### Notes

Inventory entry is for Class A status properties north of Olive Ave between Court St and Drew St, as follows: 106, 108, 108.5, 110, 112, 112.5, 114, 116, 116.5, 118, 118.5, 120, 122.5, 124, 124.5, 126, 128, 128.5, 130, 130.5, 132, 134, 134.5, 136, 142, 144, 144.5, 146, 146.5, 148, 158, 160, 160.5, 162, 162.5, 164, 166, 166.5, and 168 Olive Ave



Address: 145 Olive Ave 145-167 Olive Ave Status: Class A

Property Name: Olive Ave Row Houses, south side of Olive Avenue

Built in c. 1910 Research Report conducted by Melissa Cole

in 2006

#### Notes

Inventory entry is for Class A status properties south of Olive Ave between Court St and Drew St, as follows: 145, 145.5, 147, 151, 153, 153.5, 155, 155.5, 157, 157.5, 159, 159.5, 161, 163, 165, 165.5, 167, and 167.5 Olive Ave



Status: Class B

Status: Class B

Built in 1860



Address: 39 Ontario St 41 Ontario St, 32, 38, 44, 48, 50 Bond St E Property Name: UAW Hall

#### Notes

Property includes 39 and 41 Ontario Street and 32, 38, 44, 48, and 50 Bond Street East. Class B status applies solely to 44 Bond Street East.



Address: 17 Oshawa Blvd S

Status: Class B

Status: Class B



Built in 1900

Address: 137 Oshawa Blvd S

Address: 1314 Oxford St

Status: Class B

Property Name: St Philip's Roman Catholic Church

Built in 1900

Address: 0 Park Rd N

Status: Class A

Property Name: St George's Anglican Cemetery

Built in c. 1864

in 1999

# Notes


Earliest burial 1841



Address: 75 Park Rd N

Status: Class A

Built in c. 1930



Built in 1901



Address: 65 Park Rd S

Status: Class B

Built in 1860



Built in 1900 Research Report conducted by unknown

in 2001

Plaque Historic Building



Address: 517 Park Rd S

Status: Class A

Built in 1890



Address: 1100 Park Rd S 700, 800, 900, 1000 Park Rd S, 855 Stevenson Rd S

Status: Class A

Property Name: General Motors South Plant

Research Report conducted by Melissa Cole

in 2019

# Notes

Property includes 700, 800, 900, 1000, 1100, and 1200 Park Road South and 855 Stevenson Road South. Class A status applies only to 700 and 900 Park Road South.



Address: 871 Pinecrest Rd Status: Class A



Address: 904 Pinecrest Rd

Status: Class B



Address: 907 Pinecrest Rd

Status: Class B

Built in 1956

Address: 945 Pinecrest Rd

Address: 25 Quebec St

Status: Class B

Status: Class B







Address: 404 Raglan Rd E Status: Class A

Built in 1887



Address: 730 Raglan Rd E

Status: Class B

Built in 1885

Address: 966 Raglan Rd E

Status: Class B



Built in 1873

Address: 1251 Raglan Rd E

Status: Class A



Property Name: Mount Carmel Cemetery

Built in 1863



Address: 28 Raglan Rd W

Status: Class B

Built in 1880



Address: 62 Raglan Rd W

Status: Class A

Built in 1859

Notes Former Raglan Church



Built in 1885



Address: 376 Raglan Rd W

Address: 186 Raglan Rd W

Status: Class B

Status: Class B

Built in 1890

Address: 420 Raglan Rd W

*N* **Status:** Class A

Property Name: Harnden Cemetery

Address: 354 Richmond St W

Status: Class B

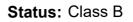




Built in 1866Research Report conducted by Su Murdoch Historical Consultingin 2003



Address: 3050 Ritson Rd N Status: Class B



Status: Class B



Built in 1870

Built in 1865

Address: 4405 Ritson Rd N

Address: 3959 Ritson Rd N

Status: Class A


Built in 1890

Address: 83 Ritson Rd S

Status: Class B



Built in 1870



Address: 356 Ritson Rd S

Status: Class A

Built in c. 1880

Notes



Address: 111 Riverside Dr S

Status: Class A



Built in 1900

Address: 883 Robson St

Address: 887 Robson St

Status: Class B

Status: Class B

Built in 1900



Built in 1900

Address: 140 Rosehill Blvd

Status: Class B



Address: 74 Rossland Rd E

Status: Class B

Built in 1855



Address: 114 Rossland Rd E Status: Class B





Address: 177 Rossland Rd W

Status: Class B

Built in 1945



Address: 455 Rossland Rd W

Status: Class B

Notes

Sept 28, 2017 Heritage Oshawa meeting



Address: 90 Roxborough St

Status: Class A

Built in 1930

## Notes

HTG-16-66



Address: 76 Royal St

Status: Class B



Address: 0 Simcoe St N

Status: Class B

Property Name: Purple Woods Conservation Area



Address: 8 Simcoe St N

Status: Class A

# Property Name: Murray Johnston's Store

Built in 1860

Address: 10 Simcoe St N 14 Simcoe St N Status: Class A

Property Name: Channel 12 Studio

Built in 1881

## Notes

Now Channel 12 Studio

Built in 1921

Address: 20 Simcoe St N

Address: 16 Simcoe St N

Status: Class B

Status: Class B

Built in 1919



Address: 22 Simcoe St N

Status: Class B



Status: Class B

Built in 1870

## Notes

Property includes 26 and 28 Simcoe Street North. Class B applies to both addresses. Significant alterations.



Address: 53 Simcoe St N Status: Class A

Property Name: Oshawa Armories

Built in 1914

Notes

Federal building



Address: 54 Simcoe St N 50. 52 Simcoe St Ν

Status: Class A

Property Name: Lovell Building

Built in 1878

# Notes

Property includes 50, 52 and 54 Simcoe Street North. Class A status applies to all three addresses. Originally McLaughlin Carriage Company.



Address: 70 Simcoe St N 72 Simcoe St N

Status: Class B

Built in 1928

# Notes

Property includes 70 and 72 Simcoe Street North. Class B status applies to both addresses.



Address: 74 Simcoe St N

Status: Class B





Address: 82 Simcoe St N 84, 86 Simcoe St N Status: Class B

Built in 1927

# Notes

Property includes 82, 84 and 86 Simcoe Street North. Class B status applies to all three addresses.



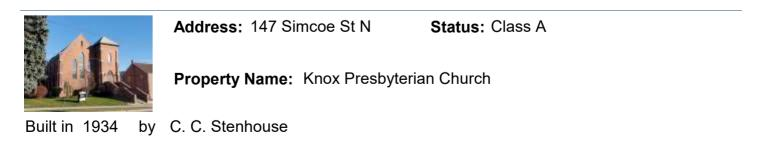
Address: 92 Simcoe St N 88, 90 Simcoe St N, 5 William St W Status: Class B

Built in 1918

## Notes

Property includes 88, 90 and 92 Simcoe Street North and 5 William Street West. Class B status applies to all four addresses.







#### Notes

Extensive alterations

Address: 177 Simcoe St N	Status: Class A	

Built in 1925





Address: 185 Simcoe St N

Status: Class B

Built in 1910



Address: 194 Simcoe St N 190, 202, 214 Simcoe St N, 195 Prince St

Status: Class A

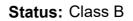
Property Name: St Gregory's Catholic Church

Built in 1892

in 1999

## Notes

Property contains 190, 194, 202 and 214 Simcoe Street North and 195 Prince Street. Class A status applies solely to 202 and 214 Simcoe Street North.





## Notes

Gates from former Schell residence



Status: Class A

in 1998

Property Name: O'Neill Collegiate and Vocational Institute

Built in 1910 Research Report conducted by unknown

# Notes

1910 Oshawa High School; 1924 Oshawa Collegiate Institute; 1930 Oshawa Collegiate and Vocational Institute





Address: 374 Simcoe St N

Status: Class B



Address: 377 Simcoe St N

Status: Class A

Built in 1920



Address: 382 Simcoe St N

Status: Class A



Address: 389 Simcoe St N

Address: 399 Simcoe St N

Status: Class A

Built in 1927

<u>E</u>

Built in 1925

Address: 400 Simcoe St N

Status: Class A



Built in 1925

Address: 404 Simcoe St N

Status: Class B

Built in 1925



Address: 408 Simcoe St N

Status: Class A

Built in 1922



Address: 411 Simcoe St N

Status: Class B





Built in 1925

Address: 426 Simcoe St N

Address: 422 Simcoe St N

Status: Class A

Status: Class A



Built in 1925

Address: 431 Simcoe St N

Status: Class B



Address: 432 Simcoe St N

Status: Class B

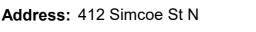
Built in 1922



Address: 435 Simcoe St N

Status: Class B

Built in 1920



Status: Class A





Address: 447 Simcoe St N

Status: Class A

Built in 1928



Built in 1925

Address: 455 Simcoe St N

Address: 448 Simcoe St N

Status: Class B

Status: Class A



Built in 1925

 Address: 458 Simcoe St N
 Status: Class B

 Built in 1925
 Built in 1925



Address: 461 Simcoe St N

Status: Class B



Address: 462 Simcoe St N

Status: Class B

Built in 1918

Built in 1925

Address: 468 Simcoe St N

Address: 465 Simcoe St N

Status: Class B



Built in 1920

Address: 469 Simcoe St N

Status: Class B

Built in 1920



Built in 1928



Address: 475 Simcoe St N

Address: 474 Simcoe St N

Status: Class B

Status: Class B



Address: 478 Simcoe St N

Built in 1923



Address: 481 Simcoe St N

Status: Class A

Built in 1920

Address: 482 Simcoe St N

Status: Class B



Built in 1924



Address: 485 Simcoe St N

Status: Class B

Built in 1920



Built in 1927



Address: 489 Simcoe St N

Address: 488 Simcoe St N

Status: Class B

Status: Class A



Address: 495 Simcoe St N

Built in 1925

Address: 496 Simcoe St N

Status: Class B

Built in 1929

Address: 498 Simcoe St N

Status: Class B



Built in 1929

Address: 628 Simcoe St N

Status: Class B



A

Address: 685 Simcoe St N

Status: Class B



Address: 691 Simcoe St N

Status: Class B



Address: 705 Simcoe St N

Status: Class A

Property Name: Greenbriar

Built in 1928

Address: 732 Simcoe St N

Status: Class B

Built in 1860

Address: 742 Simcoe St N

Status: Class B



Built in 1890



Address: 762 Simcoe St N

Status: Class B

Built in 1860



Address: 829 Simcoe St N

Status: Class A



Address: 852 Simcoe St N

Status: Class B



Address: 855 Simcoe St N



Address: 863 Simcoe St N

St N Status: Class A



Address: 870 Simcoe St N

Status: Class B

Address: 871 Simcoe St N

Status: Class A



Address: 879 Simcoe St N

Status: Class A



Address: 895 Simcoe St N

Status: Class A



Address: 1055 Simcoe St N

Status: Class A

Property Name: St Gregory's Cemetery





Address: 1563 Simcoe St N

Status: Class B

Built in 1946



Address: 1600 Simcoe St N

Status: Class A

Status: Class B

Built in 1946



Built in 1947

Notes

Corners of the building are rounded



Address: 1620 Simcoe St N

Status: Class B

Built in 1943



Address: 1621 Simcoe St N

Status: Class B



Address: 2300 Simcoe St N

**Property Name:** Core Windfields Farm Area, excluding Northern Dancer Cemetery which is Designated

Status: Class A

Built in c. 1935

in 2002

#### Notes

The Arena was originally built for Colonel R.S. McLaughlin between 1914 and 1917 and located at Parkwood Estate (270 Simcoe St N). In 1935 the Arena and "Barn 2", were dismantled and moved; stone by stone, marked and re-built at McLaughlin's newly purchased land (which became Windfields Farm). He named the farm Parkwood Stables.



Built in 1870





Address: 3180 Simcoe St N

Address: 3245 Simcoe St N

Status: Class B

Status: Class B



Address: 3284 Simcoe St N



Address: 3285 Simcoe St N

Status: Class A

Status: Class B

Property Name: Columbus United Church

Built in 1872 Research Report conducted by Melissa Cole

in 2006

Plaque Historic Building



Address: 3292 Simcoe St N

Status: Class B

Address: 3300 Simcoe St N

Status: Class B



Address: 3315 Simcoe St N

Status: Class B

Built in 1874



Address: 3395 Simcoe St N

Status: Class B



Address: 3510 Simcoe St N

Status: Class B

Built in 1860

Built in 1880

Address: 3525 Simcoe St N

Status: Class A



Address: 3526 Simcoe St N

Status: Class B

Status: Class B



Built in 1895



Address: 4391 Simcoe St N

Address: 4318 Simcoe St N

Status: Class B





Address: 1 Simcoe St S 3, 5 Simcoe St S, 3, 5, 7 King St E Status: Class B

Built in 1860

## Notes

Property includes 1, 3 and 5 Simcoe Street South and 3, 5 and 7 King Street East. Class B status applies to all six addresses.



Address: 7 Simcoe St S

Status: Class B

Built in 1860

# Notes

Significant alterations



Address: 9 Simcoe St S

Status: Class B

Built in 1860

Notes

Significant alterations

Address: 11 Simcoe St S Status: Class B Built in 1860





Address: 19 Simcoe St S

Status: Class B

Built in 1875



Address: 21 Simcoe St S 23 Simcoe St S Status: Class B

Built in 1875

## Notes

Property includes both 21 and 23 Simcoe Street South. Class B status applies to both properties.



Address: 25 Simcoe St S

Status: Class B



Address: 29 Simcoe St S 27, 33 Simcoe St S

Property Name: Bradley Block

Status: Class B

Built in 1920

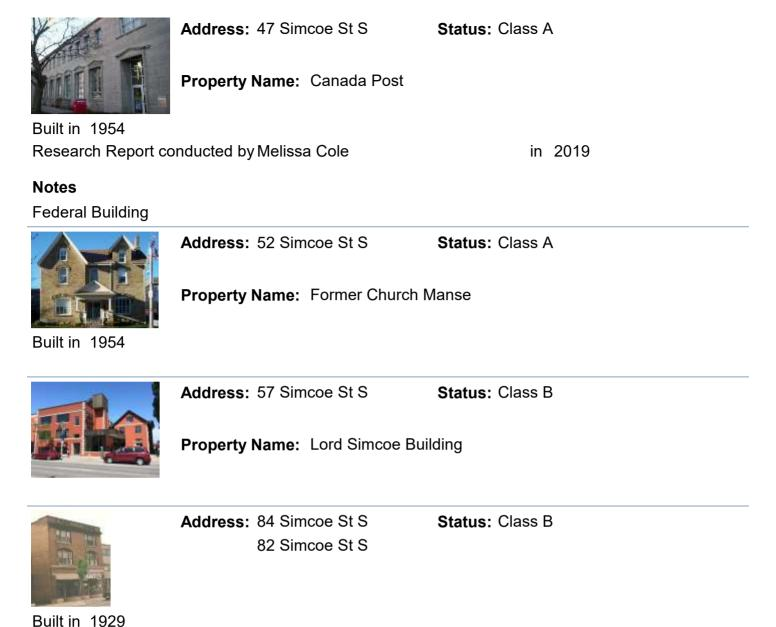
# Notes

Property includes 27, 29 and 33 Simcoe Street South. Class B status applies to all three addresses.



Address: 44 Simcoe St S

Status: Class A



#### Dunt III 192

#### Notes

Property includes both 82 and 84 Simcoe Street South. Class B status applies to both addresses.

Status: Class B

Address: 86 Simcoe St S





Property Name: Girl Guide House

Built in 1915



Address: 136 Simcoe St S 134, 138, 140, 142 Simcoe St S Status: Class B

Built in 1900

## Notes

Property includes 134, 136, 138, 140 and 142 Simcoe Street South. Class B status applies to all five addresses.



Address: 148 Simcoe St S 154, 156 Simcoe St S Status: Class B

Built in 1890

## Notes

Property includes 148, 154 and 156 Simcoe Street South. Class B status applies to all three addresses.



Address: 149 Simcoe St S

Status: Class B

Built in 1860



Address: 169 Simcoe St S

Status: Class B



#### Notes

Identified as "Madison Apartments" in the 1940, 1954, 1964, 1974 and 1984 City Directories



Address: 179 Simcoe St S 187 Simcoe St S Status: Class B

Built in 1860

## Notes

Property includes both 179 and 187 Simcoe Street South. Class B status applies only to 179 Simcoe Street South.



Address: 251 Simcoe St S 255 Simcoe St S Status: Class B

Built in 1940

## Notes

Property includes both 251 and 255 Simcoe Street South. Class B status applies only to 251 Simcoe Street South.





Address: 291 Simcoe St S

Status: Class B

Property Name: Victoria Apartments





Address: 356 Simcoe St S

Status: Class B

Built in 1880



Address: 357 Simcoe St S

Status: Class A

Property Name: Holy Cross School

Built in 1942 Research Report conducted by Melissa Cole

in 2008



1000

Built in 1880



Address: 373 Simcoe St S

Address: 370 Simcoe St S

Status: Class B

Status: Class B

Property Name: Holy Cross Church



Address: 399 Simcoe St S

Status: Class B

Built in 1880

## Notes

Significant alterations



Built in 1890

Address: 486 Simcoe St S Status: Class B Property Name: St James Church

Built in 1942

Address: 505 Simcoe St S

Status: Class B

Property Name: St George's Ukrainian Seniors Centre

Built in 1925

in 2006

## Notes

Seniors Centre, former South Simcoe School



Address: 566 Simcoe St S 568 Simcoe St S Status: Class B





Address: 750 Simcoe St S

Address: 728 Simcoe St S

Status: Class B

Status: Class B

Built in 1870



Address: 809 Simcoe St S

Status: Class B

Built in 1840

#### Notes

2nd oldest house in Oshawa

Address: 824 Simcoe St S

Status: Class A



Property Name: Cedardale United Church

Built in 1867 Research Report conducted by unknown

in 2001

Plaque Historic Building



Address: 853 Simcoe St S

Status: Class B





Address: 1110 Simcoe St S

Address: 1225 Simcoe St S

Status: Class B

Status: Class B

Built in 1910



Built in 1905



Address: 132 Stevenson Rd N

Status: Class B

Built in 1926

Notes

Relocated from 68 Park Rd N c. 1997



Address: 1042 Stone Cottage Cres

Status: Class B

Built in 1880



Address: 107 Sutherland Ave

Status: Class B





Address: 291 Thornton Rd N

Status: Class A

Status: Class A

Status: Class B

Status: Class A

Property Name: Isaac French House

Built in c. 1861

in 2002



Address: 744 Thornton Rd N Status: Class A

Property Name: Beckett House

Built in 1837Research Report conducted by Marg Jackson/Patricia Nealin 1997

Address: 3325 Thornton Rd N

Address: 4397 Thornton Rd N



Property Name: St Paul's Cemetery

Built in 1835



Built in 1875





Address: 1090 Townline Rd N Status: Class A

Property Name: Trevail House

Address: 3572 Townline Rd N

Built in c. 1852Research Report conducted by Su Murdoch Historical Consultingin 2003

Built in 1938

Address: 1998 Walreg Dr

Status: Class B

Status: Class B

Built in 1873

## Notes

Originally a schoolhouse

Address: 42 Warren Ave

Status: Class B



Built in c. 1928



Address: 68 Wayne Ave 66 Wayne Ave Status: Class B

Built in c. 1925

# Notes

Property includes both 66 and 68 Wayne Avenue. Class B status applies to both addresses. Formerly a train station, relocated to present site.





Address: 62 Whiting Ave

Status: Class A

Built in 1940



Address: 20 William St E 101 Simcoe St N Status: Class B

## Notes

Property includes both 101 Simcoe Street North and 20 William Street East. Class B status applies solely to 20 William Street East.



Address: 309 William St E

Status: Class A

Built in 1925



Address: 601 Wilson Rd N

Status: Class B

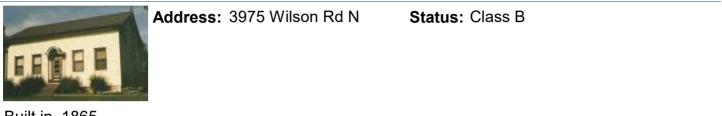


Address: 3061 Wilson Rd N 3151 Wilson Rd N Status: Class B

Built in 1880

## Notes

Property includes 3061 and 3151 Wilson Road North. Class B status applies only to building at 3151 Wilson Road North.



Built in 1865



# Notes

Former MacKenzie School House



Address: 900 Winchester Rd E Status: Class A

Property Name: Elim Cemetery

Built in 1863

# Notes

It's thought that the pillar in the cemetery came from Elmcroft Farm/Windfields Farm



Address: 1317 Winchester Rd E Status: Class B

Built in 1880

